

#### REPUBLIC OF TURKEY MINISTRY OF FORESTRY AND WATER AFFAIRS



## Sand and Dust Storm (SDS) Forecast and Virtual SDS Center

#### Kahraman OĞUZ

koguz@mgm.gov.tr Meteorological Engineer Turkish State Meteorological Service

International Workshop on "Meteorology, sand and dust storm, combating desertification and erosion"

FTEOROLO







#### Dust plays a major role in several aspects of the Earth System.

- Dust aerosols transported from the surrounding deserts (Sahara, Arabia, etc.) and semi-arid areas have great importance for the climate, human activities, land and marine ecosystems and health.
- For these reasons, the various modeling studies for the dust transport forecast has been carried out.





#### **Main Dust Source Areas**

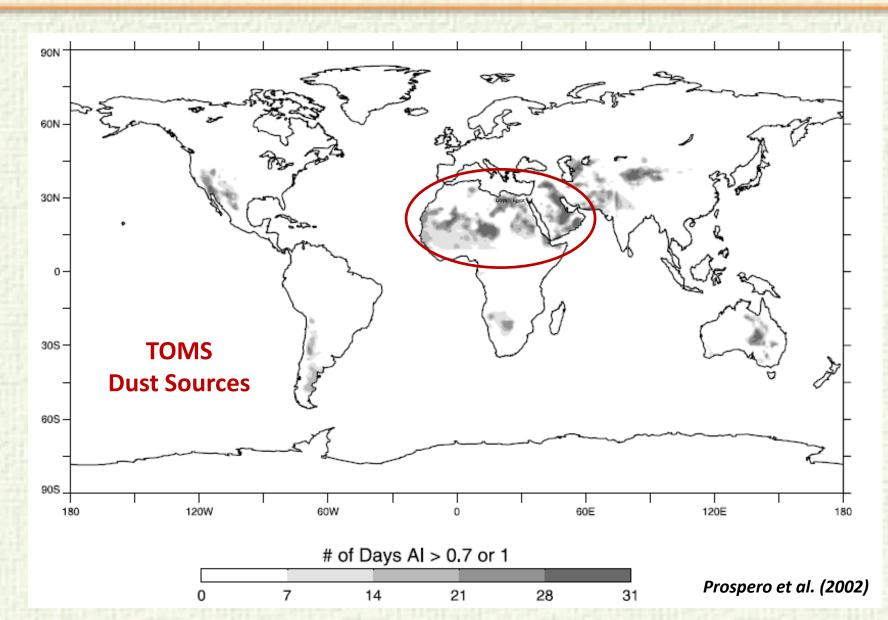






#### **Global Distribution of Dust**









#### The Lifetime of Dust Particles in the Atmosphere(Tegen and Lacis, 1996)

Particle Size (µm)	0.2	0.3	0.4	0.8	1.5	2.5	5.0	8.0
Atmosph. lifetime (hour)	231	229	225	219	179	126	67	28

dust raised by north-easterly winds and travelling to the Lesser Antilles in the next 6 days

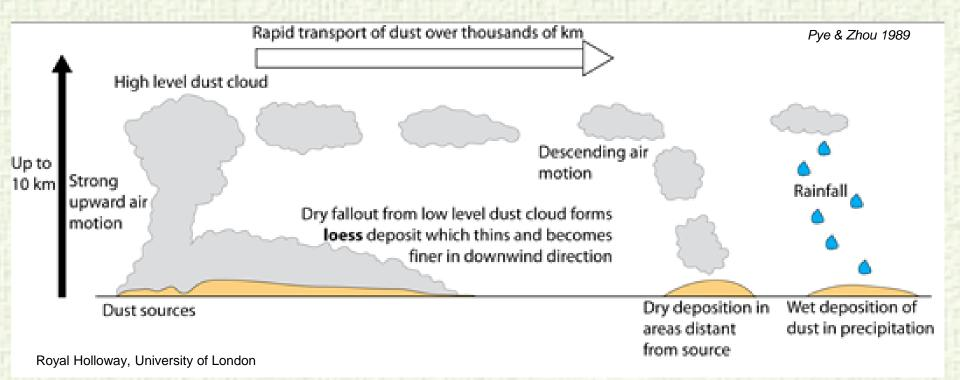
Dust RGB - 200706200800





Mineral dust aerosols controlled by dominant winds in the atmosphere transport as vertically with vertical movements.

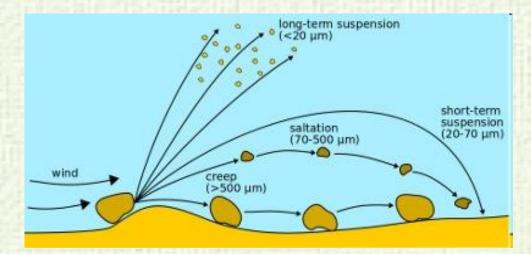
> At the end, they deposite as dry and wet over earth surface.



#### **Dust Transport Mechanism**



#### **Emission**



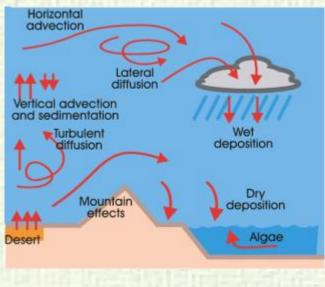
- Soil Texture/Wetness
- Vegetation
- > Wind

Republic of Turkey The Ministry of Forestry and Wate

Surface Turbulance

**Dust Emission is Heterogeneous and Small Spatial Phenomenon** 





- Emission
- Mixing
- Long-range transport
- Wet and dry deposition


**Dust Transport is Global Phenomenon** 



#### **Type of Dust Storms**



Synoptic dust storms (large scale weather systems) Well captured by models.




Pre-frontal winds

Post-frontal winds

Large-scale trade winds

Mesoscale dust storms Poorly captured by models.



Downslope winds

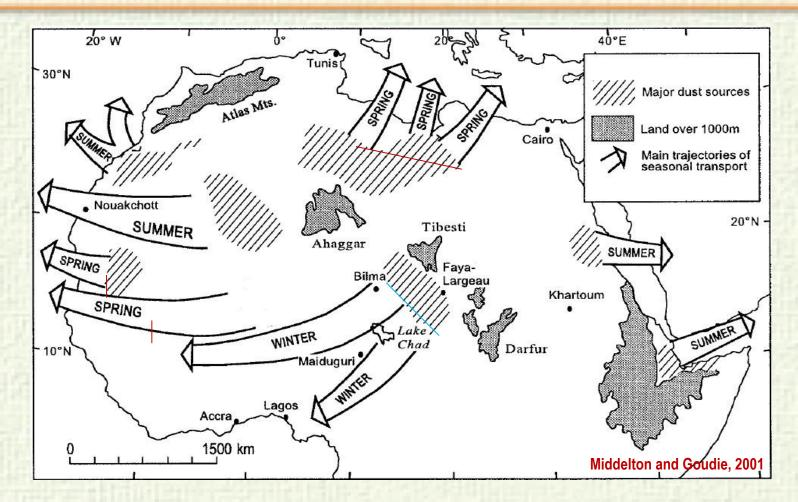
Gap flow

Convection

Haboobs Basart, S. (2014)

### Sources and Main trajectories of African Dust





> Most dust transport events over Mediterranean are western and southwestern component.

> Dust transport pathway is through Mediterranean and North Athlantic on **spring season**, while Arabian and again North Athlantic on **summer season**.

> The pathway is through Gulf of Guinea on winter season.

Republic of Turkey The Ministry of Forestry and Wate





## **SDS Forecast at TSMS by**

## **BSC-DREAM8b** Model





The BSC-DREAM8b dust transport model has been established at TSMS in cooperation with Spanish Met. Service (AEMET & BSC) under the EU TAIEX Small Grants Program.

The operational forecasts by BSC-DREAM8b have been started in June 2010. Estimates are publishing at the website of TSMS.











#### The main general features of the original DREAM model (Nickovic et al. 2001) are:

- > Dust production scheme (Shao et al. 1993) with introduced viscous sub-layer (Janjic, 1994).
- Soil wetness effects on dust production (Fécan et al. 1999).
- > Dry deposition (Giorgi, 1986) and below cloud scavenging.

➢ Horizontal and vertical advection, turbulent and lateral diffusion (Janjic, 1994) represented as for other scalars in the Eta/NCEP model.

## The developments included in the BSC-DREAM8b v1.0 model (<u>Pérez et al. 2006a</u>, <u>Pérez et al. 2006b</u>) are:

➢ Eight size transport bins between 0.1 and 10 µm range are considered following Tegen and Lacis (1996). Within each transport bin, dust is assumed to have time-invariant, sub-bin log-normal distribution employing the transport mode with mass median diameter of 2.524 um and geometric standard deviation 2.0.

➤ Dust-radiation interactions are taken account. Dust affects the radiative fluxes at the surface and the top of the atmosphere and the temperature profiles at every model time step when the radiation module is processed (<u>Pérez et al. 2006b</u>).

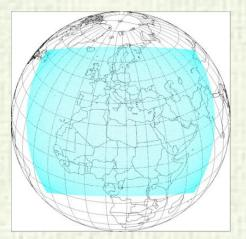
➢ Grid points acting as desert dust sources are specified using arid and semiarid categories of the global USGS 1-km vegetation data set and the FAO 4-km global soil texture data set.

#### https://www.bsc.es/earth-sciences/





	MGM/BSC-DREAM8b
Particle Size	0.15, 0.25, 0.45, 0.78, 1.3, 2.2, 3.8 and 7.1 $\mu m$
Forecast Area	Europe, Africa and Turkey
Forecast Products	Dust Surface Concentration Dust Load Dry and Wet Deposition
Forecast Period	72 hours by 3h steps
Initial and Boundary Conditions	ECMWF IFS (Integrated Forecast System) Global Model





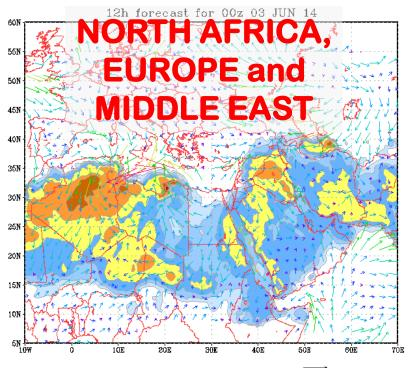
#### **BSC-DREAM8b Forecast Domains**

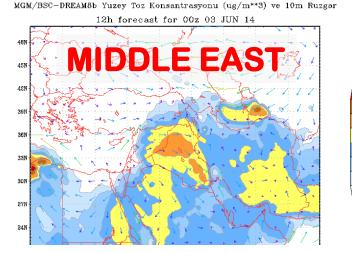
- 25



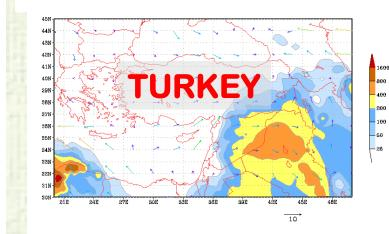


MGM/BSC-DREAM8b Yuzey Toz Konsantrasyonu (ug/m\*\*3) ve 10m Ruzgar





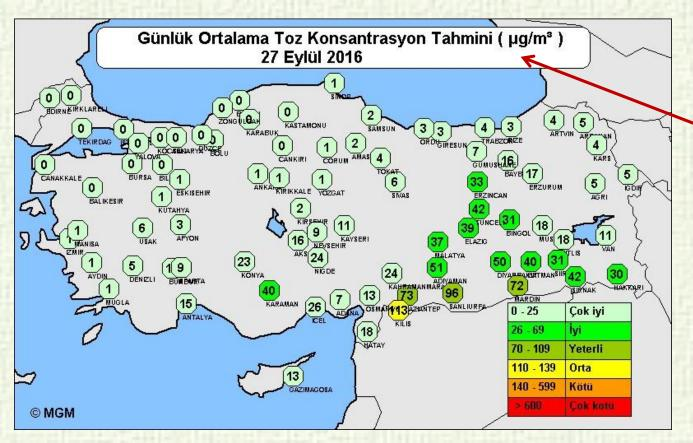
MGM/BSC-DREAM8b Yuzey Toz Konsantrasyonu (ug/m\*\*3) ve 10m Ruzgar 12h forecast for 00z 03 JUN 14







SDS Warning System has been operating for the people living in urban centers. The system is in operational use providing 48 hours forecasts. The results are available on the internet.



Daily Mean Dust Concentration Forecast (μg/m3) 27 September 2016



#### SDS Warning System (Map)



iller	26 Eylül 2016, Pazartesi								27 Eylül 2016, Salı											
mer	Ort.	Mak.	00	03	06	09	12	15	18	21	Ort.	Mak.	00	03	06	09	12	15	18	21
Adana	3	6	0	0	0	2	5	6	4	3	7	11	3	4	5	7	10	11	10	7
Adiyaman	47	98	9	9	10	22	54	97	98	79	51	62	62	48	51	56	60	58	41	32
Afyon	21	46	21	6	8	15	36	46	26	5	3	9	0	0	1	2	6	9	5	2
Agri	3	9	0	0	1	4	9	5	2	3	5	7	4	4	4	7	7	6	3	2
Aksaray	81	183	46	40	80	183	124	84	55	32	16	36	16	9	8	12	27	36	16	6
Amasya	8	14	2	7	14	9	11	11	7	6	2	6	6	5	3	1	0	0	0	0
Ankara	13	34	34	25	15	12	8	9	4	1	1	4	1	0	0	1	4	4	1	0
Antalya	21	37	37	32	13	8	12	22	23	20	15	32	13	14	32	15	12	13	10	8
Ardahan	1	4	1	1	0	0	1	1	2	4	5	9	5	6	7	9	6	3	1	0
Artvin	3	10	0	1	0	0	1	5	8	10	4	7	7	4	3	5	5	3	2	1
Aydin	0	1	0	0	0	0	0	1	1	1	1	1	1	0	0	0	0	1	1	1
Balikesir	0	1	1	1	0	0	0	0	0	0	0	0	0	0	0	0	0	0	0	0
Bartin	1	2	1	2	1	1	0	0	0	0	0	0	0	0	0	0	0	0	0	0
Batman	9	31	1	1	1	2	3	9	22	31	40	55	40	42	34	40	55	49	37	21
Bayburt	27	49	10	6	7	22	38	49	46	39	16	32	32	24	12	20	18	12	7	4
Bilecik	1	3	3	2	1	1	1	0	0	0	0	0	0	0	0	0	0	0	0	0
Bingol	9	30	0	1	1	1	3	10	22	30	31	38	35	36	33	36	38	33	22	11
Bitlis	3	11	0	0	0	2	3	3	6	11	18	31	15	14	11	13	30	31	22	12
Bolu	4	14	14	9	3	1	0	0	0	0	0	0	0	0	0	0	0	0	0	0
Burdur	29	69	13	6	7	11	40	69	60	24	10	17	9	4	8	7	17	16	11	6
Bursa	0	1	1	0	0	0	0	0	0	0	0	0	0	0	0	0	0	0	0	0
Canakkale	0	0	0	0	0	0	0	0	0	0	0	0	0	0	0	0	0	0	0	0
Cankiri	8	25	12	25	15	8	4	2	1	0	0	0	0	0	0	0	0	0	0	0
Corum	10	17	8	15	17	10	11	8	5	4	1	4	4	3	1	0	0	0	0	0
Denizli	11	32	5	3	5	5	25	32	10	4	5	9	4	3	4	3	7	9	7	5
Diyarbakir	20	69	3	3	3	3	5	22	50	69	50	74	74	67	54	52	53	42	35	22





# Virtual SDS Center (WDCC) at TSMS





Weather, Dust and	ogical Service I Climate Center (WDCC)
Main Page Sand and Dust Storm (SDS)	Weather Forecasts Climate Predictions Ankara Ministerial Decleration
<ul> <li>Euro-Mediterranean</li> <li>Middle East</li> <li>Worksho</li> <li>North Africa (NMMB/BSC-DUS Meteorology, Sand</li> <li>and Dust Storm,</li> <li>Combating</li> <li>Desertification and</li> <li>Erosion</li> </ul>	peration on Environment and Meteorology between Islamic Republic of Iran, Republic of Iraq, State of Qatar, Syrian Arab Republic, Republic of Turkey

## http://www.wdcc.mgm.gov.tr/



1600

800 400

200

- 100 60

25

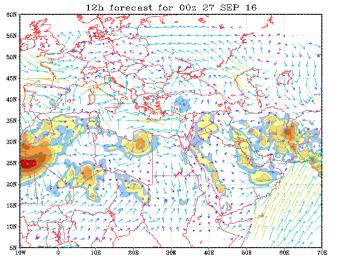


#### Sand and Dust Storm (SDS) Forecast

Mediterranean

Туре	Map Animation
Region	Euro-Mediterrenean   Middle East   North Africa(NMMB/BSC-DUST)   MSG-Dust-Image
Parameter	Concentration Dust Load Dry Deposition Wet Deposition
Hour ( GMT )	00   03   06   09   12   15   18   21   24   27   30   33   36   39   42   45   48   51   54   57   60   63   66   69   72

TMS/BSC-DREAM8b Surface Concentration (ug/m\*\*3) and Wind at 10m  $\,$ 

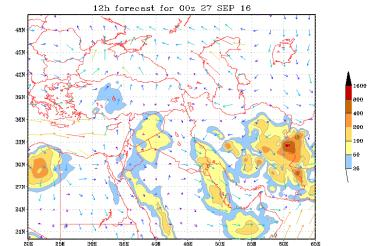


Concentration
Dust Load
Dry Deposition
Wet Deposition

# SDS Forecasts for the Mediterranean, Middle East

Sand and [	Dust Storm (SDS) Forecast Middle East	
Туре	Map   Animation	
Region	Euro-Mediterrenean Middle East North Africa(NMMB/BSC-DUST) MSG-Dust-Image	
Parameter	Concentration   Dust Load   Dry Deposition   Wet Deposition	
Hour ( GMT )	00   03   06   09   12   15   18   21   24   27   30   33   36   39   42   45   48   51   54   57   60   63   66   69   72	)

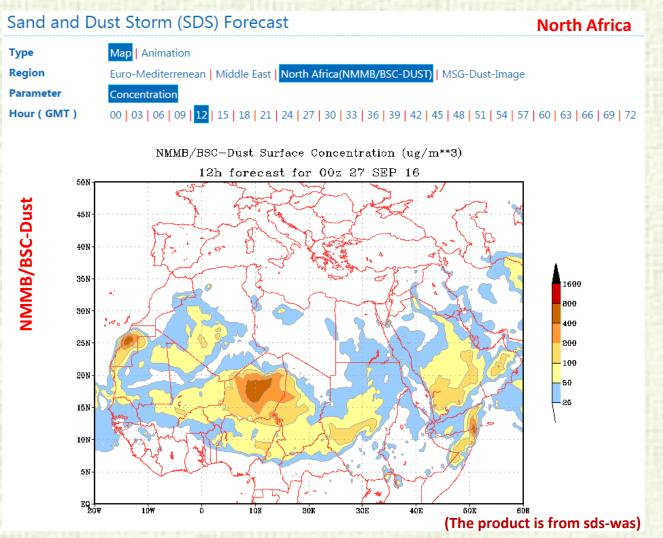









#### **SDS Forecasts for North Africa**













# **WMO SDS-WAS**

## World Meteorological Organization Sand and Dust Storm Warning, Advisory and Assessment System





Sand and Dust Storm Warning Advisory and Assessment System (SDS-WAS) had been formed in WMO-AREP (Atmospheric Research and Environment Program). The establishment of the SDS-WAS project is a response to interest of more than 40 WMO members to improve capabilities for more reliable sand and dust storm forecasts.

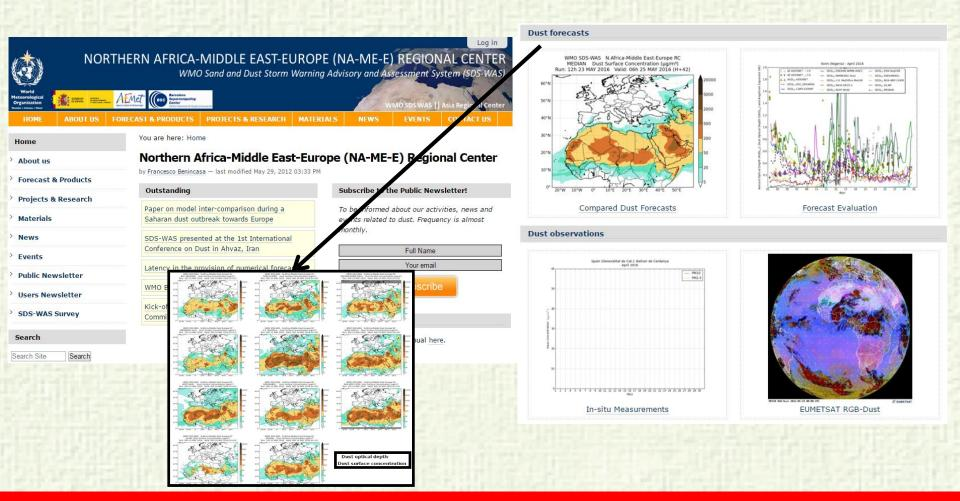
WMO has 2 different SDS Center located at Spain and China. The responsibility area of Spain covers Europe, North Africa and Middle East. China is responsible from Asia Region.



### Northern Africa-Middle East-Europe (NA-ME-E) Regional Center

METEOROLOJ

#### WMO Sand and Dust Storm Warning Advisory and Assessment System (SDS-WAS)



### http://sds-was.aemet.es/





Workshop on "Meteorology, Sand and Dust Storm (SDS),



WMO







**Combating Desertification and Erosion**"

22-26 Feb. 2011, Istanbul 21-25 Nov. 2011, Antalya 26-28 Nov. 2012, Ankara 28-31 Oct. 2013, Istanbul









#### REPUBLIC OF TURKEY MINISTRY OF FORESTRY AND WATER AFFAIRS

#### International Workshop on "Meteorology, sand and dust storm, combating desertification and erosion"





ETEOROLO

## **THANK YOU FOR YOUR ATTENTION...**

#### Kahraman OĞUZ

koguz@mgm.gov.tr Meteorological Engineer Turkish State Meteorological Service

International Workshop on "Meteorology, sand and dust storm, combating desertification and erosion"

